

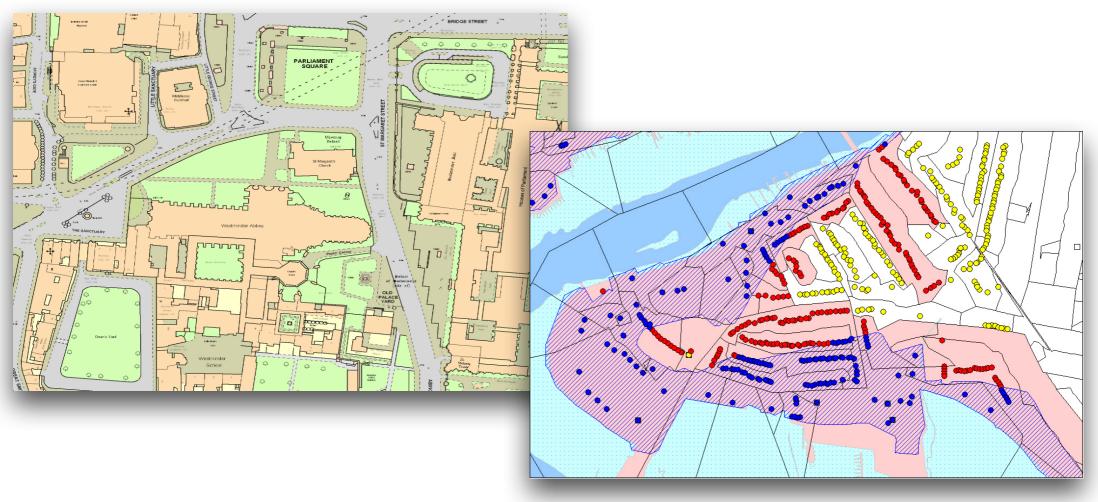
It's about Place not Space

James Brayshaw Director of Sales & Market Development

18 July 2012

Location

- Everything happens somewhere
- Location is a key driver of decision-making for the public and private sectors
- Over 80% of data has a spatial element



Ordnance Survey Great Britain

- Ordnance Survey is 220 years old
- Civilian organisation since 1983; 1150 staff
- Independent Government Department and Executive Agency reporting directly to a Government Minister
- Trading Fund since April 1999
- Annual Report for 2010/11: Revenue of £129.4m, profit before exceptional items of £24.1m, dividend £6.3m
- Headquarters in Southampton with 28 field offices around Great Britain



Ordnance Survey today

- Creates and maintains the 'master spatial database' of Great Britain from which others derive benefit
- Manages complete national large scale digital data down to building level detail
- Maintains a database of 460 million features with approximately 5,000 changes made daily
- In 2010/11, 99.9% of real world features were represented in the database within six months of completion on the ground
- From the database, Ordnance Survey produces a range of digital data and paper maps for business, leisure, educational and administrative use

Provides the underpinning geographic framework for Great Britain

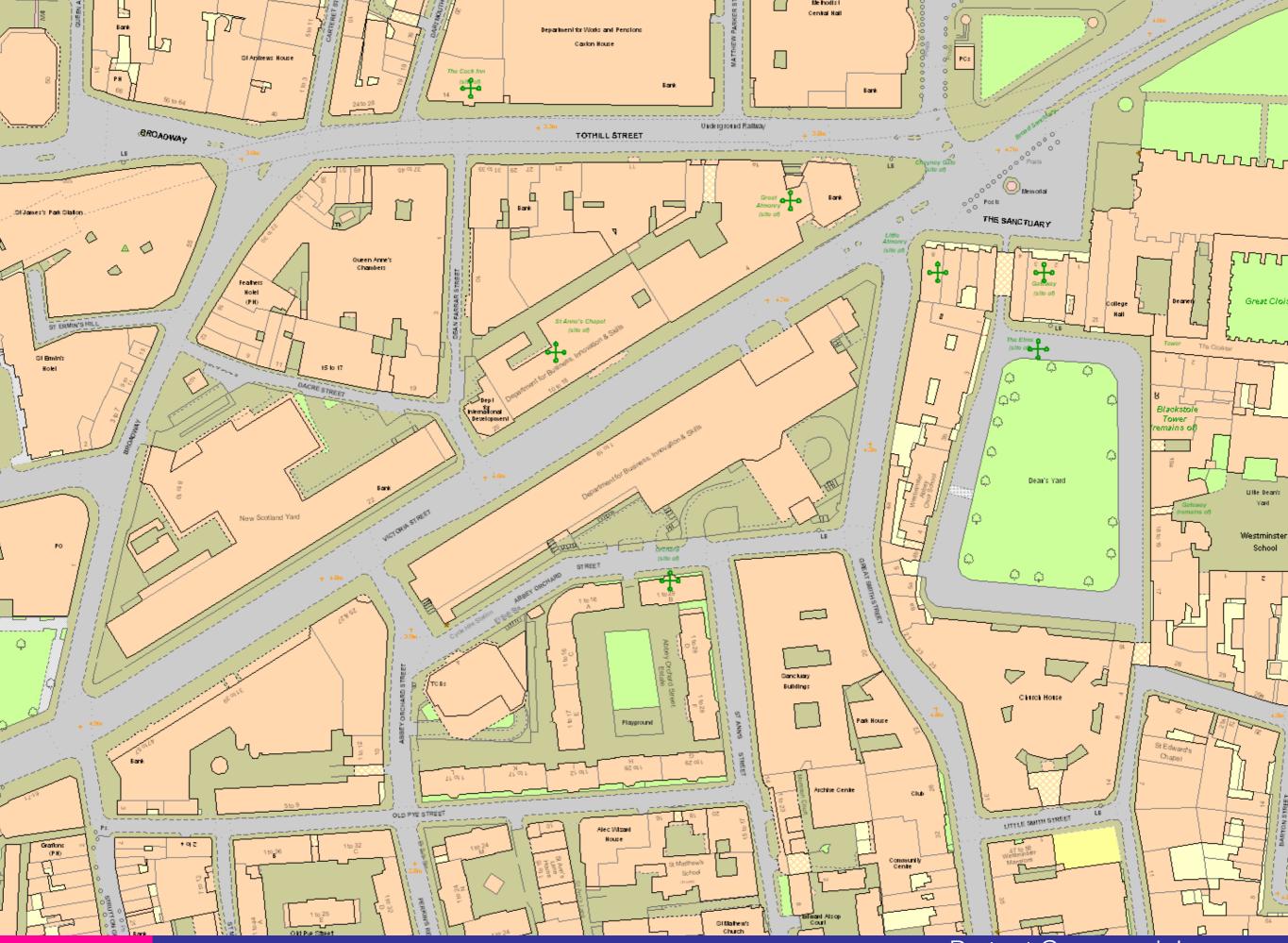


Updating the Ordnance Survey database



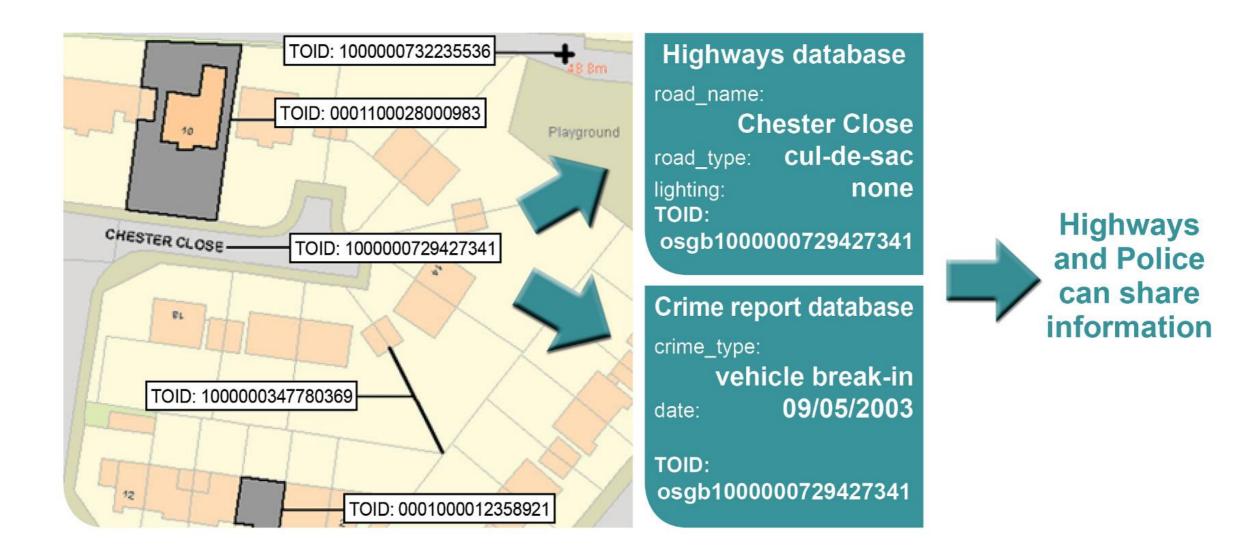
Wide Range of Customers and Markets



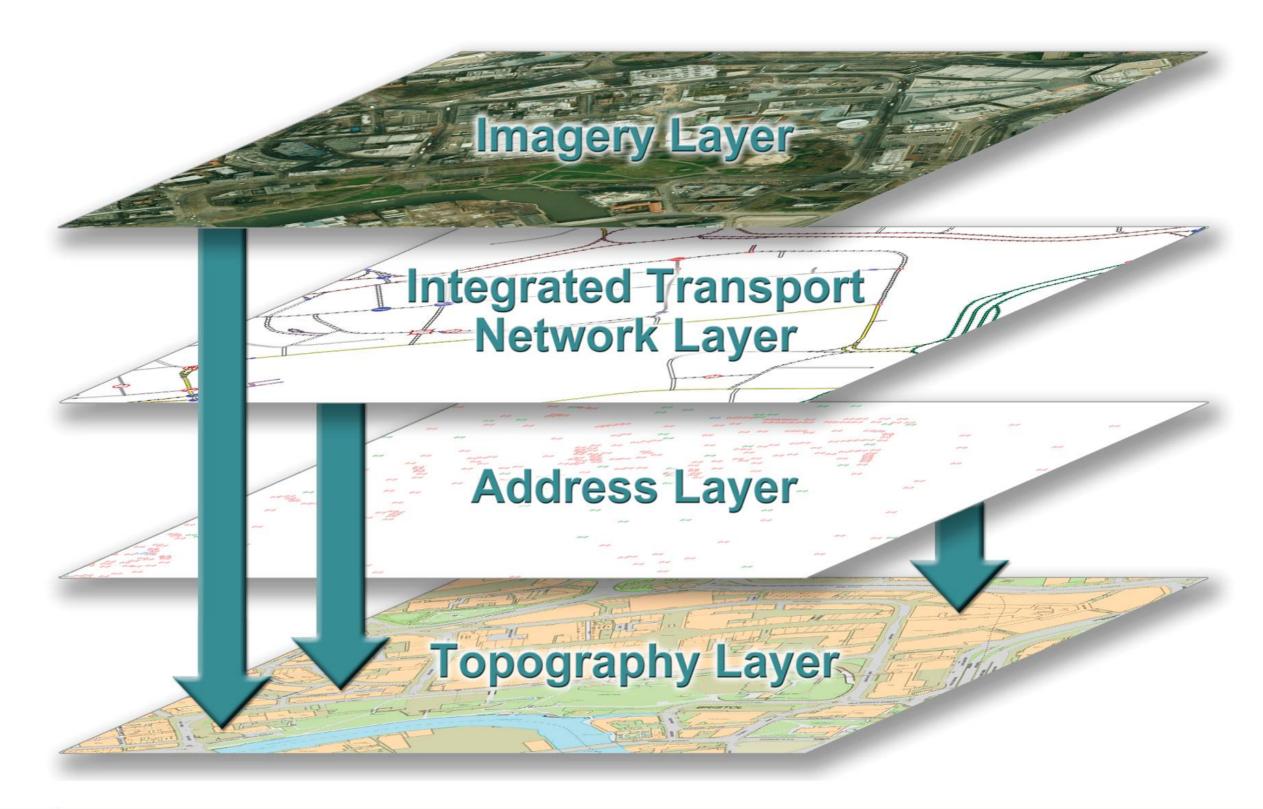


A database to connect via real world information

 Every object represented in OS MasterMap has a unique Reference identifier called a TOID. These TOIDs can be used to connect other information and are linked to other core references

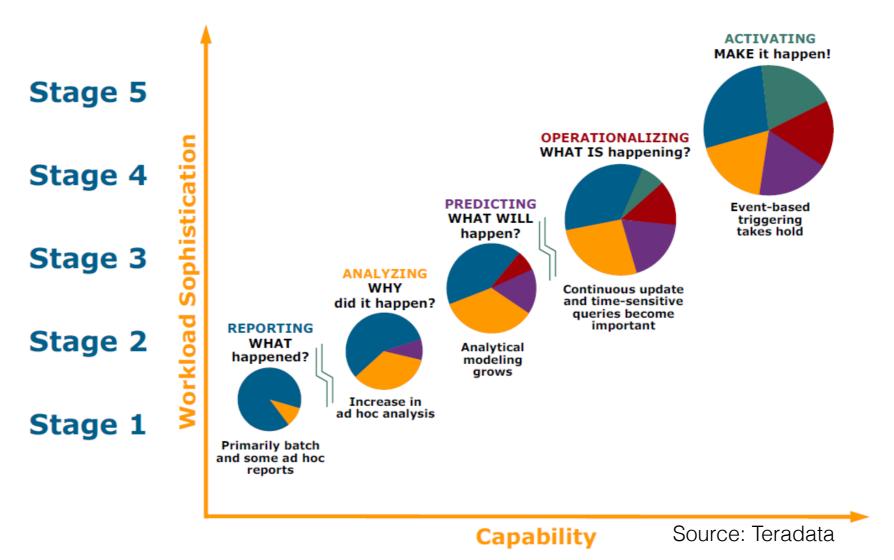


OS MasterMap current layers



Big data and location analytics is changing the world

- Big data gives us the ability to:
 - harness structured and unstructured data
 - ask provocative questions of it





Ordnance Survey and IBM Netezza What does TAFKAT do for us?



Stress Testing

Evaluation Results – Product Testing

Internal Analytics	Status	Current	Netezza
The Address Layer 2 queries listed in AI_M2_INTERFACE_DATA_SQL.sql (which test for any invalid combinations of attributes in the dataset).	Improve	~3 hours	17 mins
Topology check of OS MasterMap Topography Layer Topo Lines and Topo Areas.	New	N/A	3 mins 3 secs
Address Layer 2 features that are matched to Topography Layer buildings (TOID reference) but do not sit spatially within them.	New	N/A	25 mins
Features within each of the OS MasterMap layers which reference a feature that no longer exists in the product (e.g. Address Layer 2 "Reference to Cartographic Text TOID" to Topography Layer "TOID").	New	N/A	6x queries at ~1 min each
Count of OS MasterMap Topography Layer Topo Lines below 5cm (by length split at 1mm intervals).	New	N/A	37 secs
Number of OS MasterMap Topography Layer Topo Lines with a Descriptive Term of "Inferred Property Closing Links" which don't have a Topo Area with a Descriptive Term of "Multi Surface" on either side of them.	New	N/A	36 hrs

Data Queríes

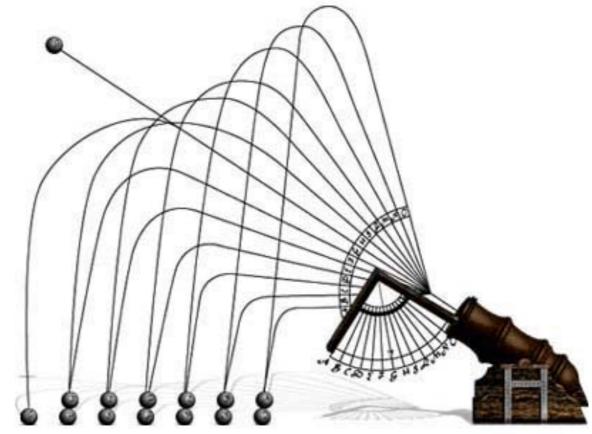
Evaluation Results – Stakeholder Questions

External Analytics	Status	Current	Netezza
What length of the GB coastline is made up of	Improve	~2 weeks	4 mins 26
"beach"?			secs
What is the remotest point (point farthest from a	Improve	~1 day	27 mins 22
metalled road) in the country?			secs
Vhat is the farthest point from the coastline? Improve	~1 day	9 mins 12	
-	Improve	aruay	secs
What is the number of each Address Layer 2 base	Improve	~2 days	1 min 9 secs
function falling within each of the GOR boundaries?			1 1111 9 9009
Locate potential high rise blocks of flats (using OS	Improve	~3 days	49 secs
MasterMap Address Layer 2 and Topography Layer).			49 3003

(x) Find the derivative g(x+h)-g(x) Lines Tangen -2xh-Develop Understanding

Evaluation Results – External Analytics

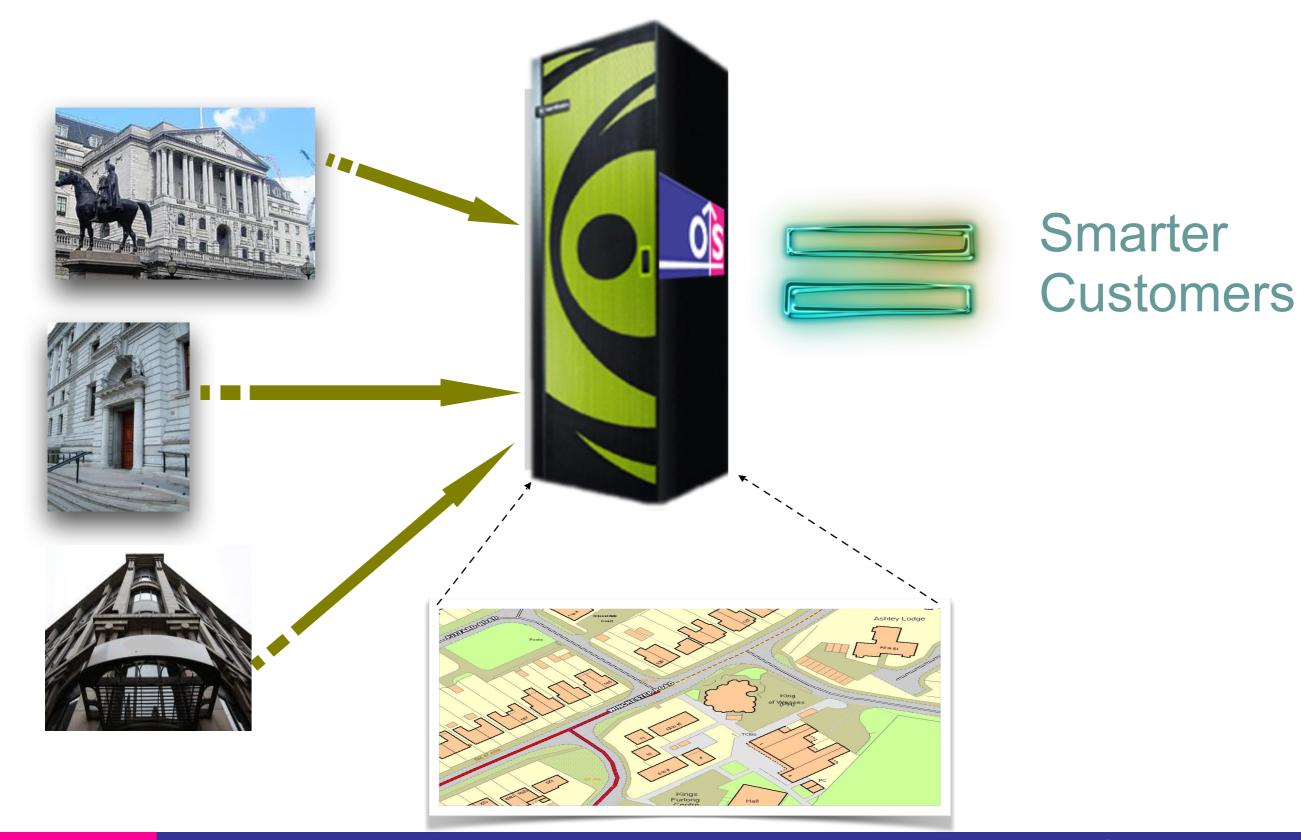
External Analytics	Status	Current	Netezza
Counts the numbers of postcodes [Code-Point]; addresses [Address Layer 2]; and addressable building polygons [Topography Layer] that fall with the Environment Agency flood polygons.	New	N/A	2 hrs 28 mins 24 secs



Customer

Prototyping

Adventures with Customer Data



Conclusions

Stress Data Queríes Testing

Develop Customer Understanding Prototyping

Contact for further information

James.Brayshaw@ordnancesurvey.co.uk

Customer Service Centre Ordnance Survey Adanac Drive SOUTHAMPTON United Kingdom SO16 0AS

Phone: +44 (0)8456 05 05 05 Email: customerservices@ordnancesurvey.co.uk Website: www.ordnancesurvey.co.uk