LEH LADAKH BIKE EXPEDITION '2012





Get the Real Feel of Adventure...


Bike Expedition Schedule

- ➤ Day 01 04 July 12 Pune to Chandigarh (Travel by Train)
- ➤ Day 02 05 July 12 Reach Chandigarh, Collect bikes & Stay
- ➤ Day 03 06 July 12 Chandigarh to Manali (300 Kms)
- Day 04 07 July 12 Enjoyment at Manali
- Day 05 08 July 12 Manali to Jispa (150 Kms)
- Day 06 09 July 12 Jispa to Pang (200 Kms)
- ➤ Day 07 10 July 12 Pang to Tso Moriri (200 Kms)
- Day 08 11 July 12 Tso Moriri to Leh (250 Kms)
- > Day 09 12 July 12 Leh Sight Seeing (50 Kms)
- ➤ Day 10 13 July 12 Leh to Pangong Tso (150 Kms)
- ➤ Day 11 14 July 12 Pangong Tso to Leh (150 Kms)
- ➤ Day 12 15 July 12 Leh to Numbra Valley (140 Kms)
- ➤ Day 13 16 July -12 Numbra Valley to Leh (140 Kms)
- > Day 14 17 July 12 Leh to Kargil (240 Kms)
- ▶ Day 15 18 July 12 Kargil to Srinagar (220 Kms)
- Day 16 19 July 12 Srinagar to Jammu (300 Kms)
- ➤ Day 17 20 July 12 Bike Courier & start Return Journey
- ➤ Day 18 21-July 12 Jammu to Pune (Travel by Train)
- ➤ Day 19 22 July 12 Reach Pune

Places of Interest

Chandigarh to Manali – Favourite Holiday Destination for people around the world,

Pandoh Dam, Naggar Castle, Hidimba temple, Manali Market, Scenic Locations enroute, Fruits



Manali to Jispa – Rohtang Pass, Deadliest road in the world, Tent stay at Jispa





Jispa to Pang – Deepak Tal, Nala, Sarchu, Barlacha, Suraj Tal, Zing zing bar, 21 Gatta Loops






Pang to Tso Moriri – Morey Planes, Tso Kar, Sumdo, Tso Moriri (Biggest Lake of Ladakh)



Tso Moriri to Leh – Sumdo, Indus River, Welcome to Leh



Leh Sight Seeing – Shey Palace, Thicksey Monestry, Hall of Fame, Shanti Stupa, Leh City



Leh to Pangong Tso – Chang La 17500Ft, World famous Pangong Lake, Spangmik




Leh to Numbra Valley - Khardung La (18380 Ft) World's Highest Motorable Road, Cold

Desert of Diskit, Double hump Camel, High Altitude, South Pulu, North Pulu



Leh to Kargil – Magnetic Hill, Indus-Zanskar sangam, Lamayuru Monestry, Snake route, Fotula-Highest point on Leh Srinagar Highway, Kargil – The place of war 1999.




Kargil to Srinagar - Drass Sector, War memorial, Battle Zone - Tiger Hill, Batra

Top, Rhino Horn, Pt 4827, Dangerous Zojila Pass, Sonmarg beauty, Stay in House Boat,

Dal Lake



Srinagar to Jammu - Patani Top, Nehru Tunnel, Titanic Point, First view of Kashmir Valley, Temples of Jammu, Samosa of Jammu





LAST DATE FOR REGISTRATION - 20 MAY ' 2012

For More details

Vikas Kaduskar +91 98814 22575

Satish Marathe +91 98505 20058

E-mail - gettraw@gmail.com

Website - www.giridarshan.com

Facebook Page / Profile - GET RAW

Facebook Page / Profile - Giridarshan / Giridarshan Trekking